There are multiple names for the OTET in and around Northeast Ohio:

- Ohio To Erie Trail
- Towpath Trail
- Cleveland Bicentennial Trail
- Centennial Lake Link Trail
- Wendy Park Trail
- Whiskey Island Connector Trail

Most folks in Northeast Ohio collectively call it the Towpath Trail.





Significant improvements to the trail in the past 5 years:

- Edgewater Beach Park- now part of the Cleveland Metro Parks system.
- 100% paved north of Rockside Road.
- Crushed Limestone with some asphalt Akron to Rockside Rd in Independence.
- Very safe trail Akron to Cleveland.
- Many interesting stops / destinations along the way.





Primarily a flat route which follows both the Cuyahoga River and the Ohio Canal: Cleveland to Akron.

Only four hills of any consequence heading south:

- Franklin Road Hill (111)
- Sokolowski's Tavern Hill (110)
- I 490 Mounds Hill (109)
- Downtown Akron Hill (72)





Word of caution!

Google Maps & Apple Maps have a few major errors routing in and around the flats area of Cleveland due to the Center Street Lift Bridge construction.

Use the Ride With GPS
Navigation Links found on
the OTET Website







Cleveland Edgewater Beach Park

Script Cleveland Sign
Edgewater Beach
Beach House
Ample Parking (Not Overnight)
Large Playground
Multiple weekday & weekend events












Wendy Park

Start / End of the Ohio To Erie Trail


- Whiskey Island
- Wendy Park Bridge
- Ample parking (not overnight)
- · Picnic area
- · Beach / Kayak launch
- US Coast Guard Station
- Whiskey Island Still & Eatery
- Less than a mile from Edgewater Beach








Wendy Park Bridge Artwork








Destinations / Stops close to the trail in Cleveland / West 25th Street

- Cleveland Westside Market
- Great Lakes Brewery
- Market Garden Brewery
- Ohio City Burrito
- Joy Machines Bike Shop
- Mitchell's Ice Cream Shop

There are multiple bike racks on West 25th Street.


Bring a Bike Lock





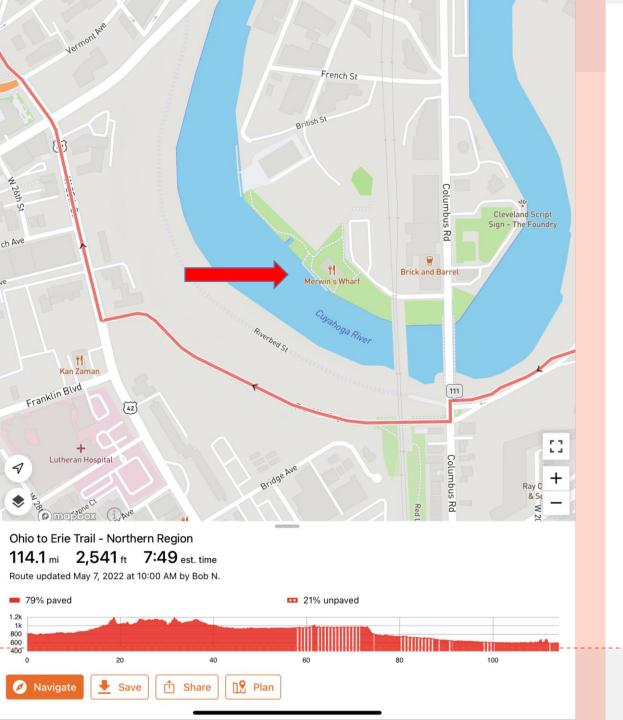
Cleveland Destinations

- Rock N Roll Hall of Fame
- Progressive Field & Rocket Mortgage Field House
- Public Square
- Flats & Warehouse District
- Colonial Arcade and East Fourth Street
- Multiple Restaurants, Bars, Hotels & Overnight Parking



Tremont: Script Cleveland Sign

- * Fabulous views of downtown Cleveland
- * Mile marker 110.5, located on Abbey Avenue
- * Great photo opportunity
- * Multiple Restaurants & Bars





Located on the banks of the Cuyahoga River with stunning views of water and wildlife. Close access to downtown Cleveland. Fantastic outdoor dining options. Mile Marker #111

1785 Merwin Avenue, CLE, OH

216-664-5696

Just south of Cleveland and the Tremont area is Steelyard Commons and the Harvard Road Trailhead

- Multiple retail options
- Fast food
- Harvard Road Trailhead
 Parallels a branch of the Cuyahoga
 River, reclaimed industrial lands & wetlands.

If you get lucky you will see a bald eagle.


• 5+ Miles to Rockside Road. Perhaps the best urban trail on the entire OTET.











Rockside Road Mile #100

- Cuyahoga Valley Scenic Railroad
- Restaurants:Yours Truly and Lockkeepers Tavern
- · Ice Cream: Malley's Chocolate
- Restrooms and plenty of free parking







Cuyahoga Valley National Park

Located south of Rockside Road, Independence, Ohio

- · Crushed limestone riding surface
- Stunning scenery
- 100% off road riding
- · Wildlife & greenery abundant























Boston Store (Mile #90.5)

Peninsula, Ohio (Mile #87)

Restaurants:

Fischer's Cafe, Winking Lizard

- Century Cycles (rentals & repairs)
- Crooked Kettle Popcorn
- Arts & Crafts
- Restrooms
- Cuyahoga Scenic Railroad





Just south of Peninsula you will find:

- Szalay's Farm & Market (Mile #84)
- Hale Farm & Village (Mile #83)
 (2 miles off the trail on a dedicated trail.)
- Portage Path Retail (Mile #78)
 Restaurants, Shopping & Blimp
 City Bikes





- City of Akron
- Mile Marker #73
- Multiple Restaurants & Shopping
- Brew Pubs: Lock 15 Brewing & Thirsty Dog
- Hotels
- Akron Rubber Ducks Baseball
- · Canal Park





Multiple safe areas to park

- Edgewater Park (Mile #114)
- Merwin's Wharf (Mile #111)
- Steelyard Commons (Mile #108)
- Rockside Ride (Mile #100)
- Brecksville Station Trailhead (Mile #94)
- Boston Store (Mile #89)
- Peninsula Ohio (Mile #87)
- Portage Path Shopping (Mile #78)
- Canal Park (Mile #73)



